CERTIFICATE OF APPROPRIATENESS

Application Date: February 15th, 2022

Applicant: Casey Roth and Clint Johnson, agents for Gambrill H. Wagner, homeowner.

Property: 1616 Cortlandt Street, Lots 17 & 18, Tracts 16 & 19, Block 115, Houston Heights Subdivision. The property includes a historic 2,622 square foot one and a half story Queen Anne single-family residence situated on a 18,150 square foot interior lot.

Significance: Contributing Queen Anne residence, constructed circa 1913, with a detached two-story rear garage and garage apartment located in the Houston Heights East Historic District.

Proposal: Alteration—Applicant proposes build a 2,331 two story rear addition:

- Add 199 square feet to the first floor
- Add 1,142 square feet to the second floor
- Add a 499 square foot screened in porch
- Add a 268 square foot covered porch
 - Both the screened in porch and covered porch have been added to the FAR and Lot Coverage calculations
- The addition will connect to the two-story garage and garage apartment at the roofline only
- Project meets all Measurable Standards including FAR and Lot Coverage
- Proposed addition keeps all four original corners

Public Comment: No public comment received.

Civic Association: No comment received.

Recommendation: Approval

HAHC Action: -

ITEM D18 1616 Cortlandt St **Houston Heights East**

APPROVAL CRITERIA

ALTERATIONS, REHABILITATIONS, RESTORATIONS AND ADDITIONS

Sec. 33-241: HAHC shall issue a certificate of appropriateness for the alteration, rehabilitation, restoration or addition of an exterior feature of (i) any landmark, (ii) protected landmark, (iii) any building, structure or object that is part of an archaeological site, or (iv) contributing building in a historic district upon finding that the application satisfies the following criteria, as applicable:

S	D	NA		S - satisfies D - does not satisfy NA - not applicable
\boxtimes			(1)	The proposed activity must retain and preserve the historical character of the property;
\boxtimes			(2)	The proposed activity must contribute to the continued availability of the property for a contemporary use;
			(3)	The proposed activity must recognize the building, structure, object or site as a product of its own time and avoid alterations that seek to create an earlier or later appearance;
			(4)	The proposed activity must preserve the distinguishing qualities or character of the building, structure, object or site and its environment;
			(5)	The proposed activity must maintain or replicate distinctive stylistic exterior features or examples of skilled craftsmanship that characterize the building, structure, object or site;
			(6)	New materials to be used for any exterior feature excluding what is visible from public alleys must be visually compatible with, but not necessarily the same as, the materials being replaced in form, design, texture, dimension and scale;
\boxtimes			(7)	The proposed replacement of exterior features, if any, should be based on an accurate duplication of features, substantiated by available historical, physical or pictorial evidence, where that evidence is available, rather than on conjectural designs or the availability of different architectural elements from other structures;
\boxtimes			(8)	Proposed additions or alterations must be done in a manner that, if removed in the future, would leave unimpaired the essential form and integrity of the building, structure, object or site;
			(9)	The proposed design for any exterior alterations or addition must not destroy significant historical, architectural, archaeological or cultural material, including but not limited to siding, windows, doors and porch elements;
\boxtimes			(10)	The proposed alteration or addition must be compatible with the massing, size, scale material and character of the property and the context area; and
			(11)	The distance from the property line to the front and side walls, porches, and exterior features of any proposed addition or alteration must be compatible with the distance to the property line of similar elements of existing contributing structures in the context area.
				HEIGHTS DESIGN GUIDELINES
\boxtimes				In accordance with Sec. 33-276, the proposed activity must comply with the City Council approved Design Guidelines.

ITEM D18

April 21, 2022 HPO File No. 2022_0051 1616 Cortlandt St Houston Heights East

HEIGHTS DESIGN GUIDELINES MEASURABLE STANDARDS

LOT SIZE	MAXIMUM LOT COVERAG
<4000	.44 (44%)
4000-4999	.44 (44%)
000-5999	.42 (42%)
6000-6999	.40 (40%)
7000-7999	.38 (38%)
8000+	.38 (38%)

Existing Lot Size: 18,150 sf

Max Lot Coverage Allowed: 6,897 sf Proposed Lot Coverage: 4,313 sf Proposed Percentage: 38% Remaining Lot Coverage: 2, 584

\boxtimes			Maximum Floor Area Ratio (Addition and New Construction))
-------------	--	--	--	---

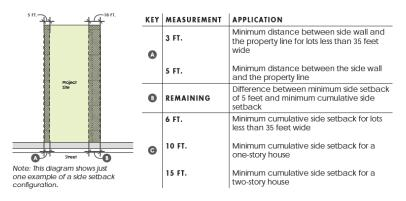
LOT SIZE	MAXIMUM FAR		
<4000	.48		
4000-4999	.48		
5000-5999	.46		
6000-6999	.44		
7000-7999	.42		
8000+	.40		

Existing Lot Size:18,150 sf Max FAR Allowed: 7,260 sf Proposed FAR: 7,256 sf

Proposed FAR Percentage: 40%

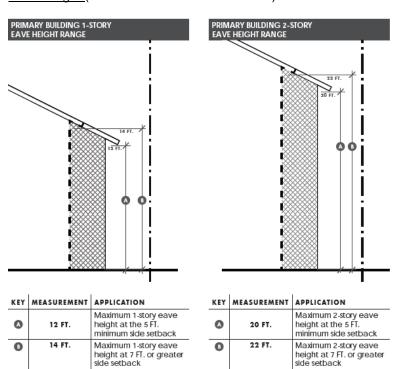
Remaining FAR: 4 sf

Side Setbacks (Addition and New Construction)



Proposed setback North: 66'-1" Proposed setback South: 30'-2" Proposed setback East: 32'-9"

Eave Height (Addition and New Construction)



Proposed eave height: 22'-4"

Houston Archaeological & Historical Commission

April 21, 2022 HPO File No. 2022_0051 ITEM D18 1616 Cortlandt St Houston Heights East

⊠ □ □ <u>B</u>	uilding Wall (P	late) Height (Addition and Ne	t (Addition and New Construction)	
N	NEASUREMENT	APPLICATION		
_	36 IN.	Maximum finished floor height (as measured at the front of the structure)		
_	10 FT.	Maximum first floor plate height		
	9 FT.	Maximum second floor plate height		
Р	Proposed finished floor: 1'-11" Proposed first floor plate height: 11'-2" (existing and proposed; no change) Proposed second floor plate height: 9'-0"			
	Porch Eave Height (Addition and New Construction)			
M	EASUREMENT	APPLICATION		
	9-11 FT.	Minimum and maximum 1-story porch eave height.		

Proposed porch eave height: 11'-0"

1616 Cortlandt St Houston Heights East

District Map



Inventory Photograph



Current Photograph



Photograph of East Elevation (Rear)



Photograph of South Elevation (Right)

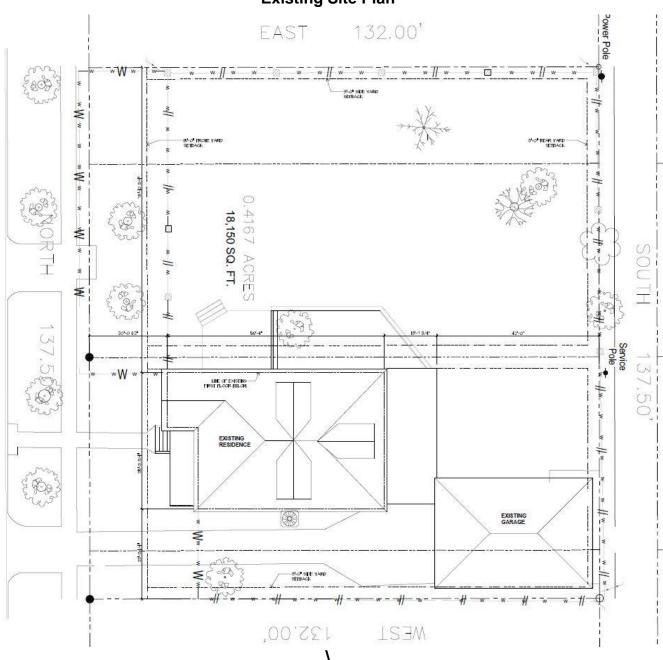


1616 Cortlandt St Houston Heights East

Photograph of North Elevation of Garage/ East Elevation of House

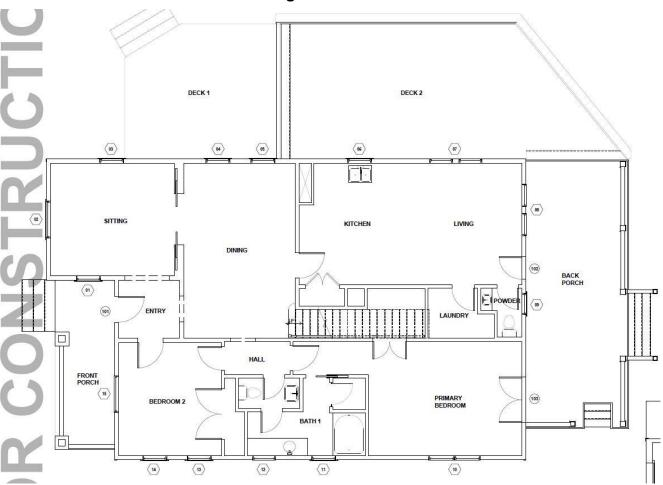


Existing Site Plan

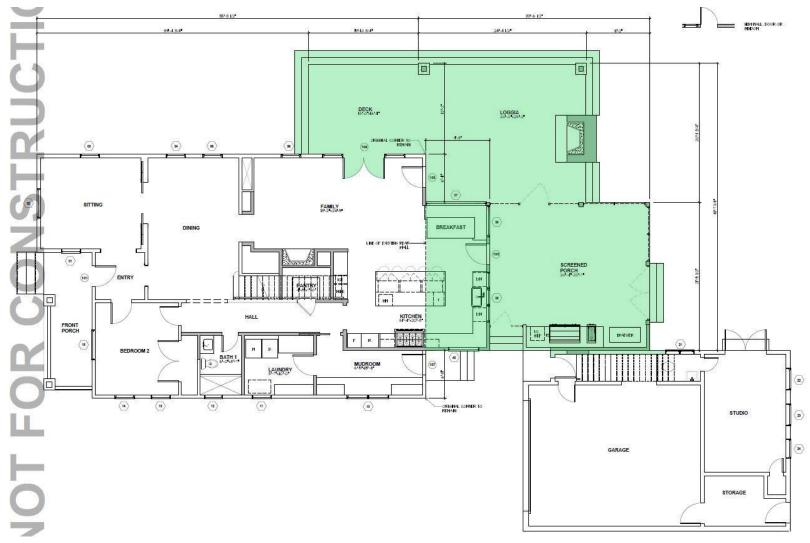


Proposed Site Plan ower Pole 132.00 EAST 9'-0' SIDE TARD SETBACK BOCCE 12560 19-c* Frohi Yard Setsack 由 ,150 SQ NEW POOL 1/1/ EXISTING RESIDENCE PROPOSED 2-STORY LHE OF EXEMPLE N MEST 135.00°

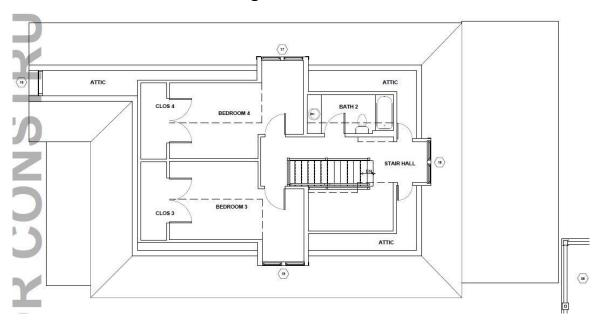
Existing First Floor Plan



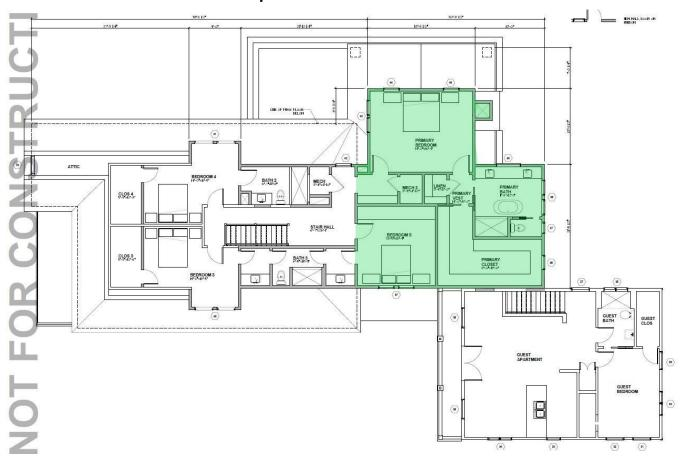
Proposed First Floor Plan



Existing Second Floor Plan



Proposed Second Floor Plan



1616 Cortlandt St Houston Heights East

Existing West Elevation



Proposed West Elevation



April 21, 2022

1616 Cortlandt St Houston Heights East

ITEM D18

HPO File No. 2022_0051

Existing North Elevation



Proposed North Elevation



1616 Cortlandt St Houston Heights East

Existing South Elevation



Proposed South Elevation



1616 Cortlandt St Houston Heights East

Existing East Elevation



Proposed East Elevation



Existing And Proposed Southwest Views



Existing SW View



Proposed SW View

Existing Northwest View



Proposed Northwest View

