HPO File No. HP2022 0145

June 30, 2022

1023 Oxford Street **Houston Heights South**

ITEM A.8

CERTIFICATE OF APPROPRIATENESS

Applicant: Daniel S. Turner, architect for Travis Player, owner

Property: 1023 Oxford Street, Lot 5, Block 221, Houston Heights Subdivision. The property includes a historic

1,880 square foot two-story wood frame single family residence and detached garage situated on

a 6,650 square foot interior lot.

Significance: Contributing bungalow residence, constructed circa 1920, located in the Houston Heights Historic

District South.

Proposal: New Construction - Garage

The applicant is proposing to construct a 572 detached garage and a 492 detached garage apartment. The detached garage / apartment is a two story, new construction which is accessible from the alley to the west of the site, it is a two-car garage. The roof pitch is 6/12 to match the

original home.

See enclosed detailed project description and drawings for further details

Public Comment: No public comment received.

Civic Association: No comment received.

Recommendation: Approval

HAHC Action: -

June 30, 2022

ITEM A.8 1023 Oxford Street Houston Heights South

HPO File No. HP2022_0145

APPROVAL CRITERIA

NEW CONSTRUCTION IN A HISTORIC DISTRICT

Sec. 33-242(a): HAHC shall issue a certificate of appropriateness for new construction in a historic district upon finding that the application satisfies the following criteria:

5	ט	NA		5 - satisfies D - does not satisfy NA - not applicable	
			(1)	The distance from the property line of the front and side walls, porches, and exterior features of any proposed new construction must be compatible with the distance from the property line of similar elements of existing contributing structures in the context area;	
\boxtimes			(2)	The exterior features of the new construction must be compatible with the exterior features of existing contributing structures in the context area;	
			(3)	The scale and proportions of the new construction, including the relationship of the width and rooflin overall height, eave height, foundation height, porch height, roof shape, and roof pitch, and oth dimensions to each other, must be compatible with the typical scale and proportions of existing contributing structures in the context area unless special circumstances, such as an atypical usulocation, or lot size, warrant an atypical scale and proportions;	
			(4)	The height of the new construction must not be taller than the typical height of existing contributing structures in the context area unless special circumstances, such as an atypical use, location, or lot size, warrant an atypical height, except that;	
				(a) Design guidelines for an individual historic district may provide that a new construction with two stories maybe be constructed in a context area with only one-story contributing structures as long as the first story of the new construction has proportions compatible with the contributing structures in the context area, and the second story has similar proportions to the first story; and	
				(b) A new construction shall not be constructed with more than one story in a historic district that is comprised entirely of one-story contributing structures, except as provided for in design guidelines for an individual historic district.	
				HEIGHTS DESIGN GUIDELINES	
\boxtimes				In accordance with Sec. 33-276, the proposed activity must comply with the City Council approved Design Guidelines.	

1023 Oxford Street Houston Heights South

HEIGHTS DESIGN GUIDELINES

In accordance with Sec. 33-276, the proposed activity must comply with the City Council approved
Design Guidelines.

\boxtimes		Maximum Lot Coverage (Addition and New Construction)
-------------	--	--

LOT SIZE	MAXIMUM LOT COVERAGE		
<4000	.44 (44%)		
4000-4999	.44 (44%)		
5000-5999	.42 (42%)		
6000-6999	.40 (40%)		
7000-7999	.38 (38%)		
8000 +	.38 (38%)		

Existing Lot Size: 6,600

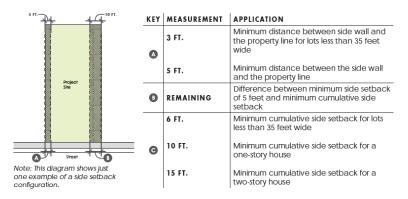
Max lot coverage percentage: 0.40

Max lot coverage: 2,640

Proposed Lot Coverage: 2,019 sq ft

Proposed Percentage: 31%

Side Setbacks (Addition and New Construction)



Proposed side setback (N): 5' Proposed side setback (S): 15' Cumulative side setback: 20'

Houston Archaeological & Historical Commission

June 30, 2022 HPO File No. HP2022_0145 1023 Oxford Street Houston Heights South

LOT SIZE	MAXIMUM FAR
<4000	.48
4000-499	9 .48
5000-599	9 .46
6000-699	9 .44
7000-799	9 .42
8000+	.40

Existing Lot Size: 6,600 sq ft Allowed FAR 0.44 is 2,904 SF Proposed FAR: 0.29 (1,928 sq ft)

Building Wall (Plate) Height (Addition and New Construction)

MEASUREMENT	APPLICATION
36 IN.	Maximum finished floor height (as measured at the front of the structure)
10 FT.	Maximum first floor plate height
9 FT.	Maximum second floor plate height

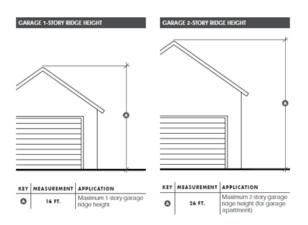
Proposed first floor plate height:8'

Rear Setbacks (Addition and New Construction)

The City of Houston requires a minimum setback of three feet from the rear property line for all properties, except under the following circumstances:

- A front-facing garage which is located with its rear wall at the alley may have a zero-foot setback.
- An alley-loading garage generally must be located to establish a minimum of 20 feet of clearance from an opposing alley-loading garage door, the rear wall of a front-facing garage, or a fence; a 24-foot clearance is preferred.

Proposed rear setback is 20' from opposite structure for alley-loading garage



Max ridge height is 24'-5 1/2" Proposed eave height is 16'-11"



PROPERTY LOCATION

HOUSTON HEIGHTS HISTORIC DISTRICT SOUTH



Building Classification Contributing

Non-Contributing

Park

6/30/2022

INVENTORY PHOTO



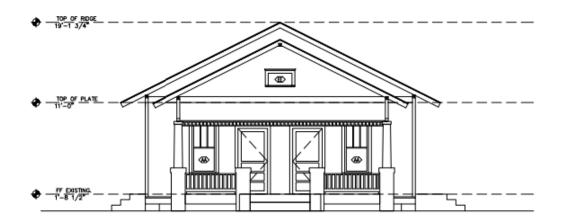
CURRENT PHOTO



1023 Oxford Street Houston Heights South

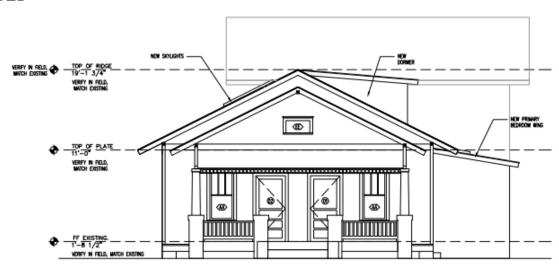
EAST ELEVATION - FRONT FACING OXFORD STREET

EXISTING



(02) EXISTING EAST (OXFORD STREET) ELEVATION

PROPOSED



PROPOSED EAST (OXFORD STREET) ELEVATION

1/4" = 1'-0"

1023 Oxford Street Houston Heights South

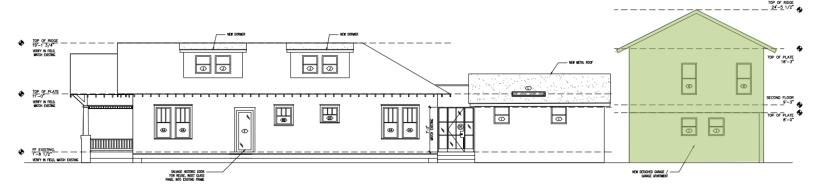
NORTH SIDE ELEVATION

EXISTING



02) EXISTING SOUTH ELEVATION

PROPOSED



01) PROPOSED NORTH ELEVATION

ITEM A.8

June 30, 2022 HPO File No. HP2022_0145 1023 Oxford Street Houston Heights South

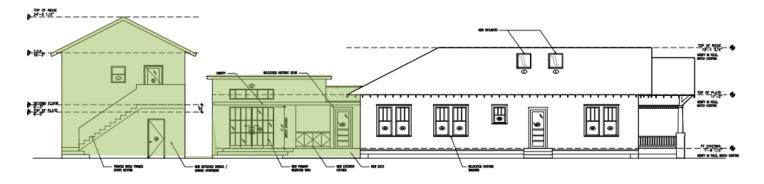
SOUTH SIDE ELEVATION

EXISTING



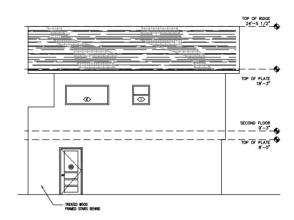
(02) EXISTING SOUTH ELEVATION

PROPOSED



PROPOSED SOUTH ELEVATION

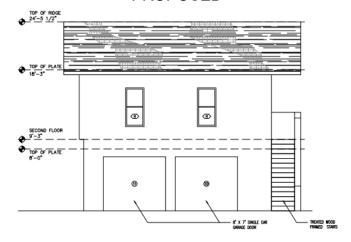
EAST (ALLEY) ELEVATIONPROPOSED



01 PROPOSED EAST ELEVATION
1/4" = 1'-0"

WEST (ALLEY) ELEVATION

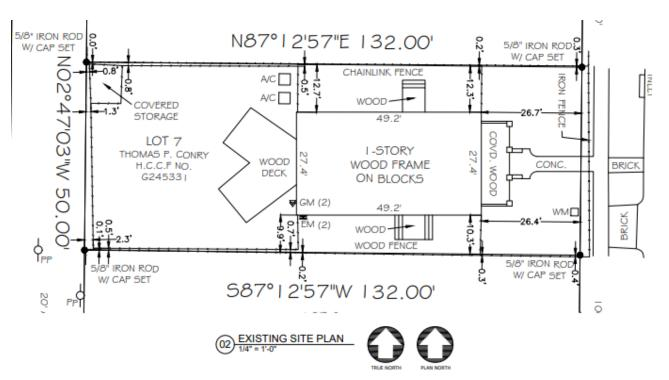
PROPOSED

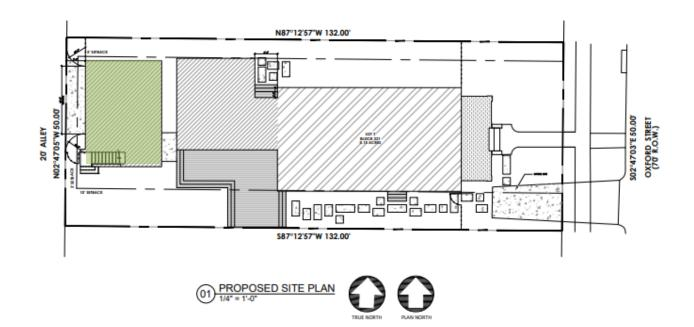


01 PROPOSED WEST (ALLEY) ELEVATION

SITE PLAN

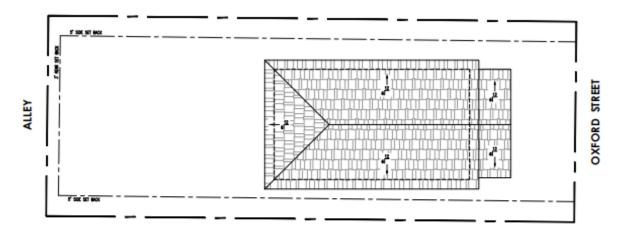
EXISTING





ROOF PLAN

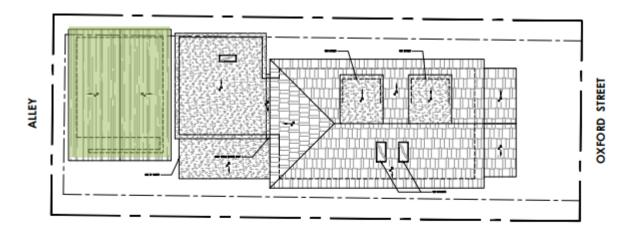
EXISTING

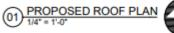










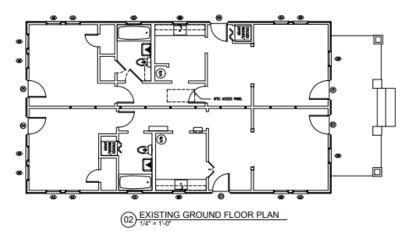


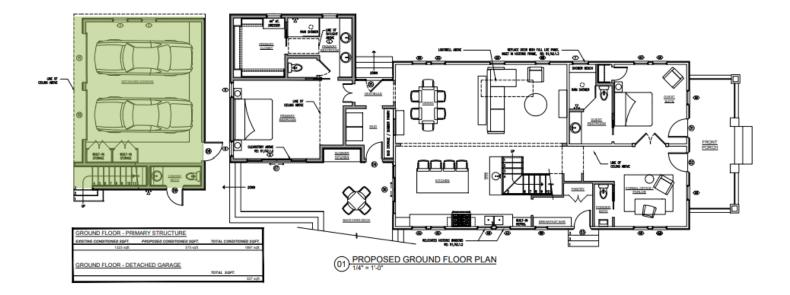


1023 Oxford Street Houston Heights South

FIRST FLOOR PLAN

EXISTING





1023 Oxford Street Houston Heights South

SECOND FLOOR PLAN

